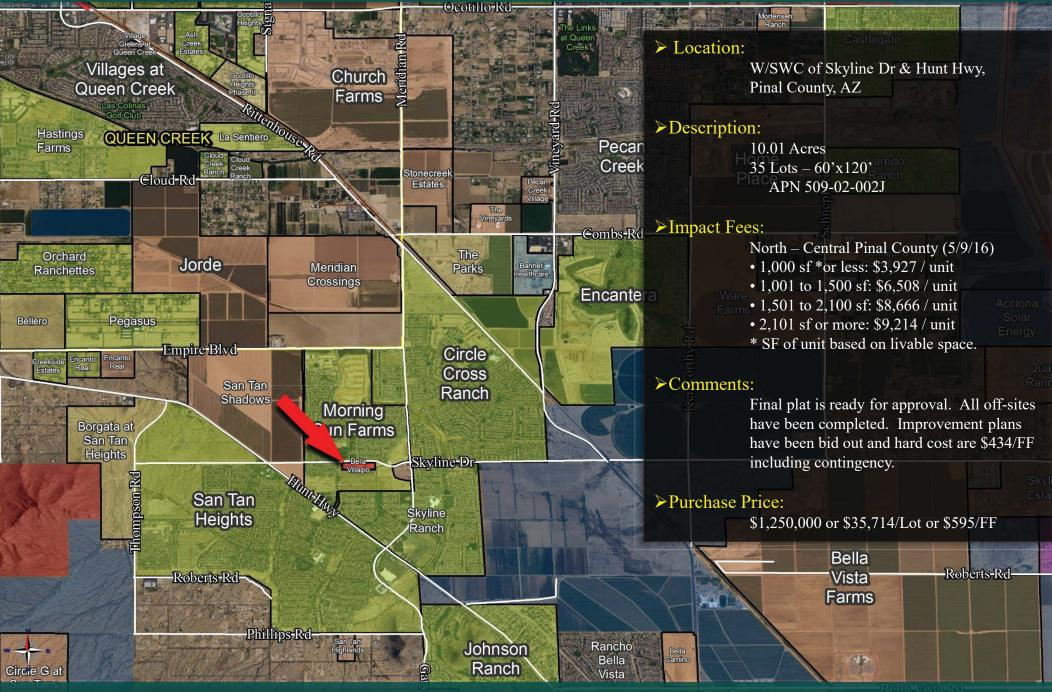
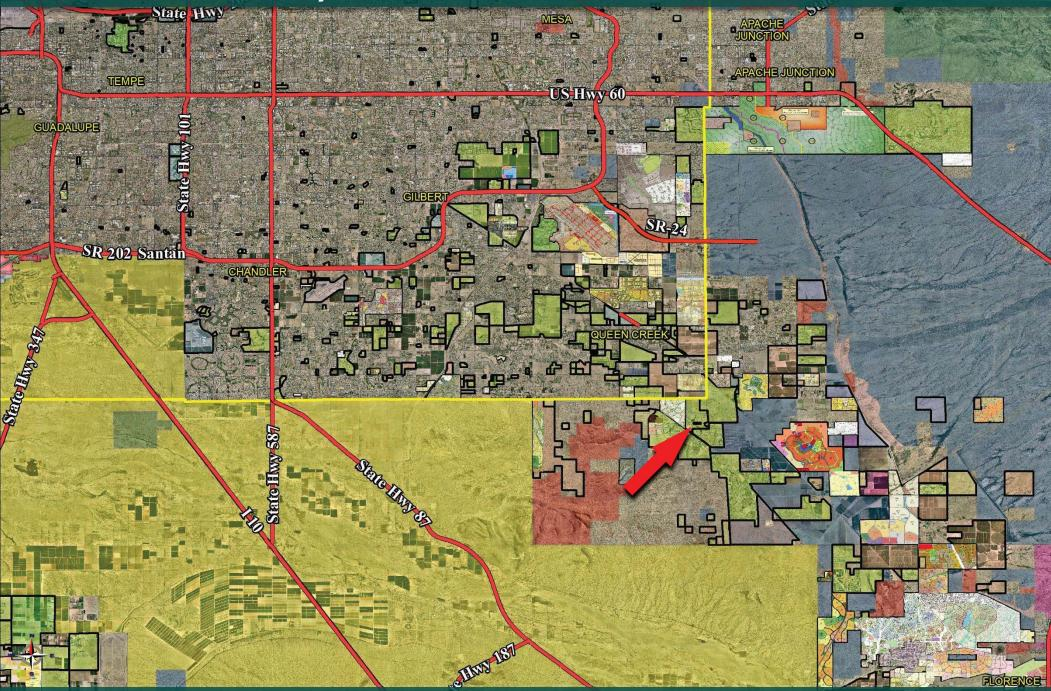
Exclusively Available

Jeff Beach	(602) 553-4120	jbeach@hogangroupaz.com
Kevin Hogan	(602) 553-4115	khogan@hogangroupaz.com
Jim Tipton	(602) 553-4110	jtipton@hogangroupaz.com




Exclusively Available

Jeff Beach| (602) 553-4120| jbeach@hogangroupaz.comKevin Hogan| (602) 553-4115| khogan@hogangroupaz.comJim Tipton| (602) 553-4110| jtipton@hogangroupaz.com



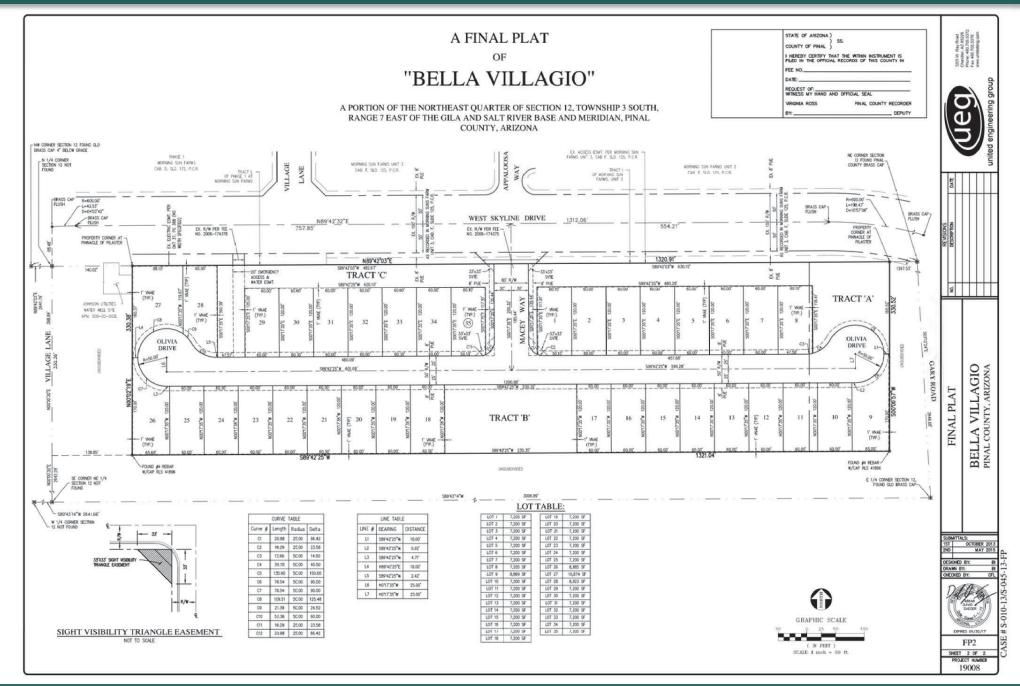
Exclusively Available

Jeff Beach	(602) 553-4120	jbeach@hogangroupaz.com
Kevin Hogan	(602) 553-4115	khogan@hogangroupaz.com
Jim Tipton	(602) 553-4110	jtipton@hogangroupaz.com



Exclusively Available

Jeff Beach| (602) 553-4120| jbeach@hogangroupaz.comKevin Hogan| (602) 553-4115| khogan@hogangroupaz.comJim Tipton| (602) 553-4110| jtipton@hogangroupaz.com



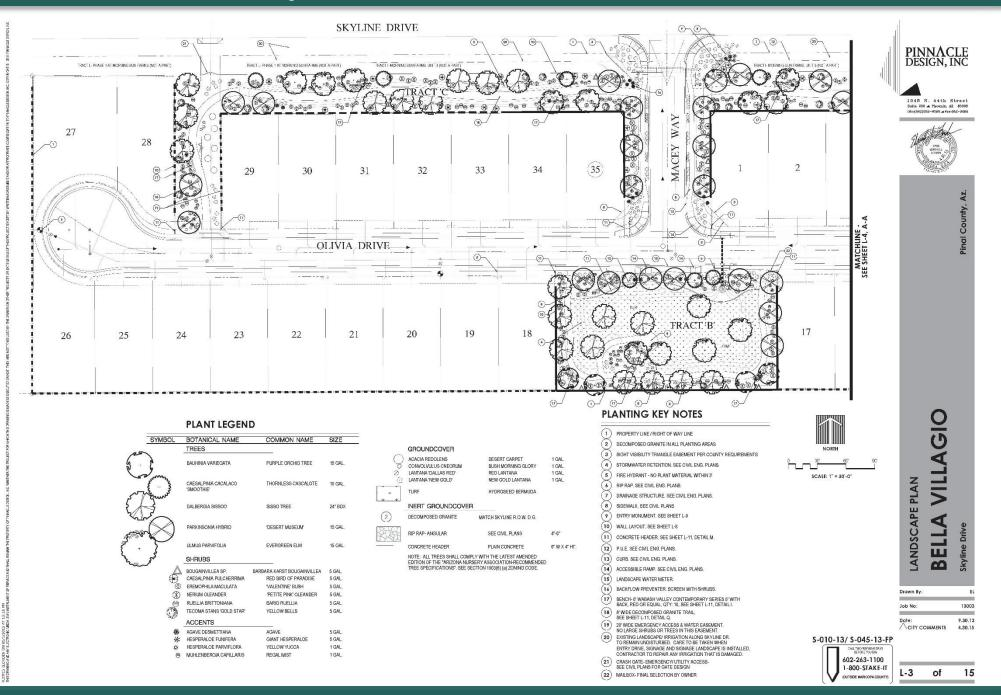
Exclusively Available

Jeff Beach	(602) 553-4120	jbeach@hogangroupaz.com
Kevin Hogan	(602) 553-4115	khogan@hogangroupaz.com
Jim Tipton	(602) 553-4110	jtipton@hogangroupaz.com

	NOTES	1. /		E PIPE TO	BE A MINIMUM OF :		LA	NDSCA	PE & IRF	RIGATIC	ON PLA	NS	VICINITY MA	P	
NERAL LANDSCAP		C	DIAME ER O	F THE LINE					FC					and	NOT TO SCALE
E PERMIT PRIOR	DBTAIN A PINAL COUNTY TO ANY WORK BEING PER OF WAY, CONTACT PINAL		ALL MAINLIN IN LANDSCA	ES AND IR PE AREAS	RIGATION EQUIPMENT OUTS DE OF COUNT	T SHALL BE PLACE Y RIGHTS OF WAY	D		гu	JK				H	\uparrow
ORKS INSPECTION	OF WAY, CONTACT FINAL SECTION AT LEAST 7 WOI		AND PUBLIC	UTILITY E	OUTS DE OF COUNT ASEMENTS (PUES) AT ARE DIRECT BUR			DEI	/					SWOE	NORTH
RIOR TO WORK.	L PLACED WITHIN PUBLIC		CONTROLLER NO. 14 OR	R WIRES TH BETTER, BL	AT ARE DIRECT BUR INDEED AND TIED OF	RIED SHALL BE R WRAPPED		REI		ILLAG					
Y SHALL BE ON	THE ACTIVE MANAGEMENT	AREA LOW	EVERY TWEL	VE (12') F	INDUED AND TIED OF EET. DURING INSTAL IOP TIED AT ALL DIR	LATION WIRES									111
PARTMENT OF WA	LIST AND APPROVED BY T		GREACER IF	AN .50 D	CREES AND BE UNTI	ED PRIOR TO		LOCATED IN THE	NORTHEAST QUARTE	R OF SECTION 12, TO	WNSHIP 3 SOUTH.				TE
E PLANT MATERIA	S OF THE ARIZONA NURSE		FLUSH CAPS		PLACED IN A VALY	VE BOX AT THE EN	D	RANGE 7 EAST C	F THE GILA AND SALT	TRIVER BASE AND ME	RIDIAN, PINAL			in the second se	
SSOCIATION OF NU	RSERYMEN	0	OF AL LAT	ERALS.					COUNTY,	ARIZONA				542 /	
RUNED UP AND MA	IN PUBLIC RIGHTS-OF-W AINTAINED AT A SEVEN (7 EIGHT, NO TREES PERMIT	7) FOOT S	SHALL BE P	LACED IN	E REGULATORS AND AN APPROPRIATELY	SIZED BOX WITH							V	ILLAGE LANE	
IF SIGHT VSIBILITY	Y TRIANGLE EASEMENT 1	THE MIN, DISTANCE 7, A	ANY AND A	L RECLAIN	") INCHES OF PEA (IED WATER USED FO	RIGATION	OWNER	SKYBRIDGE LENDING LLC		ENG NEERING GROUP	DSCAPE PINNAGLE DES	IGN INC			
ROM BACK OF CUR	ALK TO THE CENTER OF A	TREE IS 3' AND FROM S	SHALL CONF	ORM TO A	DEQ ARIZONA ADM N CLAIMED WATER QU	ISTRATIVE CODE		700° N. SCOTTSDALE RD , STE. 10 SOCTTSDALE, AZ, 85253	0 ENGINEER: 3205 W.		HITECT: 1048 NORTH 44 PHOENIX, AZ 8	THISTREET STE 200			
ONG AN ARTERIAL	L, TREES ARE TO BE LOC	ATED AT THE BACK #	ALL RECEAR	A) WALK	LINES SHAL BE DI	ISSIMILAR IN		CONTACT: BRYAN MORGANSTERF PHONE: 602.903 5967	CONTAC	31. CHRIS LENZ 480.705.5372	CONTACT ED L PHONE 602.95	LORDEN	SHEET INDEX		
L PLANT MATERIA	I PLACED WITHIN THE SIC	GHT VISIBILITY			TABLE WATER LINES	2.0		HHUNE: 002,903,0907	PHONE:	460.700.0372	eloiden@pdi-az		SHEET	TITLE	
RANGLE EASEMENT EIGHT OF 24 INCH	IS SHALL HAVE A MAXIMU ES. TOTAL HEIGHT OF LAN	JM GROWTH 5 NDSCAPING WITH 1. F	PRIOR TO P	ACING AN	Y IRR GATION SYSTE	V IN SERVICE, AN							Li	COVER SHEET	
IE SIGHT VISIBILITY	TRIANGLES EASEVENTS	SHALL NCT /	ARIZONA CE	RTIFIED BA	CKFLOW DEVICE TES	TER SHALL TEST							L-2	GENERA_NOTES	
CLUDING ALL BERN	WS/MOUNDS.		THE TEST R	ESULTS O	THE PINAL COUNTY	INSPECTOR.							1.0 1.4	PLANTING PLAN PLANTING PLAN	
RAINAGE WAYS AN	AND IRRIGATION INCLUDING D RIGHTS- OF-WAY SHAL	LL 3E MAINTAINED	AFTER INITIA	PASSED	ALL BACKFLOW DE	VICES SHALL BE							L 5	PLANTING PLAN IRRIGATION NOTES	
Y THE HOVE OWNE	R'S ASSOCIA ION OR OWN AND SAGUARO CACT SH	NER.	LOCAL UTH	TY RECURE	MENTS								L-6	INRIGATION PLAN	
ACED IN COUNTY	RIGHTS-DE-WAY		MINIMUM OF	TWO (2')	DEVICES SHALL BE	TER METER AND		PHASE 1	MORNING SUN FARMS LIMIT 21	TATION IN THE OWNER OF	N FARMS UNIT ?"		L-7 L 8	IRRIGATION PLAN WALL KEY MAP	
AY EXCEPT AS FO	LL NOT BE PLACE IN COULOWS. 1. FOR EROSION OF	CONTROL WITHIN 4 4	BE THE SAM	VICES SHA	THE METER SERVIC	E LINE. 24" X 36" X 4"		WORNING SUN FARMS* CA3D, SLD 172 P.C.R.	MORNING SUN FARMS UNIT 3 CABLE, SLD. 125 P.C.R.	CABF.S	IN FARMS UNIT 3" LD.125 F.C.R		L-9	WALL DETAILS AND ELEVATIONS	
RAINAGE WAYS; AN	ND 2. WHEN RECLAIVED W SATION SYSTEMS.	VATER CAN BE	CLASS B CO	NCRETE SI	LAB WITH PIPE SLEE TALLED, THE CONCR	VES. IF A	(c=)					110	L-107L-11 L-127L-13	PLANTING DETAILS IRRIGATION DETAILS	
REES PLACED WITH	IN SEVEN (7') FEET OF A HAVE A ROOT BARRIER IN		SECURITY C.	GER THAN	THE SECURITY CAGE	ETE SHALL BE SIX E.	(6)		SKYLINE DRIVE	· · · · ·		· · · · · · · · · · · · · · · · · · ·	L-14	PLANTING SPECIF CATIONS	
DUAGENT TO THE S	STRUCTURE.		WALLS AND	FENCES		_		ALL ALL	र पट कामेर्		- <u></u>		L-15	IRRIGATION SPECIFICATIONS	
					FENCES SHALL BE PUBLIC UTILITY EAS						k I	- 5			
	PLANT LEGENI		RIGHTS-OF-	WATS AND	PUBLIC UTILITY EA	SEMEN 5.	2					Ω I			
	FLANT LEGEN						1000		OLIVIA DRIVE			DIVIC	APPROVED BY	<u> </u>	
SYMBOL	BOTANICAL NAME	COMMON NAME	SIZE	QTY	COMMENTS							ANN I			
15	TREES											÷ ,			
5 - C	BAUH NIA VARIECATA	PURPLE ORCHID TREE	15 GAL	6	6"H., 3 W., 1"CAL							1	PINAL COUNTY ENGINEER PINAL COUNTY, DEPARTME		Date:
					STAKE IN PLACE								DIVISION OCUDITAL DEDA DELLE	THE OF DUDUC WODIE	
sam									'UNSUBDIVIE	DED*			PINAL COUNTY, DEPARTME	ENT OF FUBLIC WORKS	
Samme a	CAESALFINIA CACALACO 'SMCCTHIF'	THORNLESS CASCALOTE	15 GAL	12	5°H., 3 W., STAKE IN PLACE				"UNSUBDIVID	DEC.	\uparrow	l.		ENT OF PUBLIC WORKS	
Strange		THORNLESS CASCALOTE	15 GAL	12	5° H., 3° W., STAKE IN PLACE			KEY MAP	"UNSUBDIVIE	DE D*		Ĭ.	RE-APPROVAL EXPIRES	ENT OF PUBLIC WORKS	Date:
		THORNLESS CASCALOTE	15 GAL 24' BOX	12 28	9°H, ≰W., 1.25' CAL			KEY MAP	"UNSUBDIVID	DEC.	NORTH).		ENT OF PUBLIC WORKS	Date:
	'SMCCTHE' DALBERGIA SISSOO	SISSO TREE	24'BOX	28				KEY MAP	UKSUBDIVIC	DEC.	NORTH	Ĭ		ENT OF FUBLIC WORKS	Date:
	'SMCCTHE'				9°H, ≰W., 1.25' CAL		÷	KEY MAP	UNSUBDIVE	DEC.	NORTH	Ĭ			Date:
And and a second	'SMCCTHE' DALEERGIA SISEOO PARKINSONIA HYBRID	SISSO TREE	24'BCX 15 GAL	28 30	9'H., 4'W., 1.25'CAL. STAKE IN PLACE 5'H., 4'W., MULTI TRUNK			KEY MAP	'UNSUBDIVE	DEC.	NORTH	Ĩ	RE-APPROVAL EXPIRES		
	SMCCTHIP DALSERGIA SISSOO PARKINSONIA HYBRID ULMUS PARVIFOLIA	SISSO TREE	24'BOX	28	9'H., 4'W., 1.25' CAL. STAKE IN PLACE		÷	KEY MAP	UNSUBDIVIC	DEC.	KORTH	Ĩ	RE-APPROVAL EXPIRES		Date:
in the second se	ISMOOTHIP DALISERGIA SISSOO PARKINSONIA EYERID UUMUS PARVIEOJIA SHRUBS	SISSO TREE "DESERT MUSEJM EVERGREEN ELN	24'BOX 15 GAL 15 GAL	28 30 19	9"H, 4"W, 122"CAL STAKE IN PLACE 5"H, 4"W, MULTI TRUNK 6"H, 3"W, 75"CAL STAKE IN PLACE		÷	KEY MAP	'UNSUBDIVIC	DEC.	LORTH	l	RE-APPROVAL EXPIRES		
	SMOOTHIE DALISERGIA SISSOO PARCINISONIA EYSRID LILMUR PARVIEO JA SHRUBS	SISSO TREE TDESERT MUSEUM EVEROREEN ELM BARBARA KARST BOUGAIMALLEA	24'BOX 15 GAL 15 GAL 5 GAL	28 30 19 18	914, 4W, 122 CAL STAKE INPLACE 514, 4W, MULTI TRUNK 814, 3W, 79 CAL STAKE INPLACE PLANT AT BOOL		÷.				NORTH	I	RE-APPROVAL EXPIRES	& DEVELOPMENT	Date:
	SMOOTHE DALISERGIA SISSOO PARONSONIA EYSRID ULMUS PARVIFOLIA SHRUBS BOLGANVALLEA SP OCESALTINA 7-201 ERRUM	SISSO TREE "DESERT MUSEJM EVERGREEN ELN	24'BOX 15 GAL 15 GAL	28 30 19	9"H, 4"W, 122"CAL STAKE IN PLACE 5"H, 4"W, MULTI TRUNK 6"H, 3"W, 75"CAL STAKE IN PLACE			RI	CORD DRAWI	NG CERTIFICA	KORTH		RE-APPROVAL EXPIRES	& DEVELOPMENT	Date:
	SMOOTHIE DALISERGIA SISSOO PARKINSONIA EYSRID LILMUS PARVIFOLIA SHRUBS BIOUSAIVVILLEA SP ORESALTINIA PLOLE RRIMA DERVORTURA VILLEA SP	SISSO TREE TESSERT MUSEJM EVERGREEN ELM BARBARA KARST BOJGALMALLEA RED SIRD OF FARADISE	24'BOX 15 GAL 15 GAL 5 GAL 5 GAL	28 30 19 18 48	914, 4 W, 122 CAL STAKE IN PLACE 914, 4 W, MALTITRUIK 814, 3 W, 79 CAL STAKE IN PLACE PLANT AT BOOL PLANT AT BOOL			RI IH		NG CERTIFICA	TION	N HEREON THE BEST OF	RE-APPROVAL EXPIRES	& DEVELOPMENT	Date:
Q	SMOOTHE DALEERGIA SISSOO PARCINSONIA HYSRID ULMUS PARVIFOLIA SHRUBS BOUGANWALLEA SP OKERANIMA ZUCI ERRIVA E EKSKOHHLA VACULATA NIRTUAN JER NUCLIA DERTORMAN	SISSO TREE DESERT MUSEUM EVERGREEN ELM BARBARA KARST BOUGHWILLEA RED BRD OF FARADER WALEYTINE' SUSH THETTE PINK OLEANDER DATO RULLA	24'BOX 15 GAL 15 GAL 5 GAL 5 GAL 5 GAL 5 GAL 5 GAL	28 30 19 18 48 125 123 91	9 H., 4 W., 122 CAL 5 H., 4 W., MELTI TRUNK MELTI TRUNK 9 H. 3 W., 79 CAL 5 TAKE IN PLACE PLANT AT 6 0.0. PLANT AT 6 0.0. PLANT AT 6 0.0. PLANT AT 6 0.0. PLANT AT 6 0.0.			RI IH		NG CERTIFICA	TION	N HEREON THE BEST OF	RE-APPROVAL EXPIRES PINAL COUNTY, PLANNING RE-APPROVAL EXPIRES RE-APPROVED	& development	Date:
Q	SMOOTHE DALISERGIA SISSOO PARKINSONIA HYSRID ULMUS PARVIFOLIA SHRUBS BOLGAWWILLEA SP OACSALTINIA PUOLE PRIVA PLEVLA MOLLAN JEN AUGURANA NIRE MOLLEAN DER RULLLA BOLGAN STAVIS (GOLD STAR)	SISSO TREE DESERT MUSEUM EVEROREEN EIM BARSMA KARST BOUSAMMILLEA NRED SIRD OF MANADES VALLYTINE SUSH THETTE PIKO LANGER	24' BOX 15 GAL 15 GAL 5 GAL 5 GAL 5 GAL 5 GAL 5 GAL	28 30 19 18 48 125 123	9 H., 4 W., 1.22 CAL STAKE IN-LACE 9 H. 4 W. MILITI TRUNK 8 H., 3 W., 79 CAL STAKE IN-PLACE PLANT AT BOOL PLANT AT BOOL PLANT AT BOOL PLANT AT BOOL			RI IH		NG CERTIFICA	TION	N HEREON THE BEST OF	RE-APPROVAL EXPIRES PINAL COUNTY, PLANNING RE-APPROVAL EXPIRES RE-APPROVAL EXPIRES PINAL COUNTY ENGINEER	& development	Date:
Q	SMOOTHE DALSERGIA SISSOO PARGINSONIA EYSRID LILMUS PARVIEOLIA SHEUBS BOUGAWALEA OP ANDANIA PLOLERRIMA DELEVIDATIA MEQUATA DELEVIDATIA MEQUATA DELEVIDATIA MEQUATA DELEVIDATIA DELE RUELLA BRITTONINA TEOCIMA STRE GOLD STARE ACCENTS	SISSO TREE DESERT MUSEUM EVERGREEN ELM BARDATA KARST BOURSAMMULEA RED SIRO OF FARADISE VALENTIRE SUSH TETTITE PINE OLENDER DARIG RUELLA YELLOW BELLS	24° DOX 15 GAL 15 GAL 5 GAL 5 GAL 5 GAL 5 GAL 5 GAL 5 GAL	28 30 19 18 48 125 123 91 35	PIL 4 W. 129 CAL STATE IN PLACE PLAY M. MILIT TATE O.C. PLAY TATE O.C.		,	RI TH WY MY	CORD DRAWI REBY CERTEY THAT THE RE MADE UNDER MY SUPP KNOWLEDGE AND BELIEF	NG CERTIFICA RECORD DRAWING MEAL PRSWON OR AS NOTED, A	TION	N HEREON THE BEST OF	RE-APPROVAL EXPIRES PINAL COUNTY, PLANNING RE-APPROVAL EXPIRES RE-APPROVED	& development	Date:
Q	SMOOTHE DALSERGIA SISSOO PARKINSONIA EYSRID LILMUS PARVIFOLIA SHRUBS BOUGAINVILLEA SP OKEALTINA JUGI ERRIVA DE ELEVICHILA MOCULATA NERVIMOLEA/DER MOCEAN STAVIS GOLD STAR ACCOENTS ACAVE DESNETTIONIA	SISSO TREE DESERT MUSEUM EVERGREEN ELM BARBARA KARST BOUGHWILLEA RED BRD OF FARADER WALEYTINE' SUSH THETTE PINK OLEANDER DATO RULLA	24'BOX 15 GAL 15 GAL 5 GAL 5 GAL 5 GAL 5 GAL 5 GAL	28 30 19 18 48 125 123 91	9 H., 4 W., 122 CAL 5 H., 4 W., MELTI TRUNK MELTI TRUNK 9 H. 3 W., 79 CAL 5 TAKE IN PLACE PLANT AT 6 0.0. PLANT AT 6 0.0. PLANT AT 6 0.0. PLANT AT 6 0.0. PLANT AT 6 0.0.		,	RI TH WY MY		NG CERTIFICA RECORD DRAWING MEAL PRSWON OR AS NOTED, A	TION	N HEREON THE BEST OF	RE-APPROVAL EXPIRES PINAL COUNTY, PLANNING RE-APPROVAL EXPIRES RE-APPROVED PINAL COUNTY ENGINEER PINAL COUNTY, ENGINEER	& development	Date: Date:
© © **	SMOOTHE DALISERGIA SISSOO PARCINSONIA EYSRID ULMUS PARVIFOLIA SHRUBS BRUSS BRUBS BRUSS BRU	SISSO TREE DESERT MUSEUM EVERGREEN ELM EVERGREEN ELM RED SIRD OF INFAUDICE VALLENTIKE SUSH TETTER PROCLEMADER DAR D ROELLA YELLOW BELLS AGAVE GWAYT IESPERADE YELLOW YOLCA	24' BOX 15 GAL 15 GAL 5 GAL	28 30 19 18 48 125 125 91 35 27 30 19	91, 4 W, 129 CAL STAFE IN PLACE 91, 4 W, MAITTRUK 91, 3 W, 75 CAL STAFE IN PLACE PLAIF AT 8 0.0. PLAIF AT 8 0.0.			RI TH WY MY	CORD DRAWI REBY CERTEY THAT THE RE MADE UNDER MY SUPP KNOWLEDGE AND BELIEF	NG CERTIFICA RECORD DRAWING MEAL PRSWON OR AS NOTED, A	TION	N HEREON THE BEST OF	RE-APPROVAL EXPIRES PINAL COUNTY, PLANNING RE-APPROVAL EXPIRES RE-APPROVAL EXPIRES PINAL COUNTY ENGINEER	& development	Date:
© © **	SMOOTHE DALSERGIA SISSOO PARKINSONIA HYSRID ULMUS PARVIFOLIA SHRUBS BOUGAIVALLEA SP OREALIVA MOULAINE NERVIM ALLEA SP OREALIVA MOULAINE NERVIM ALLEA SP NERVIM ALLEA SP NERVIM ALLEA SP ADDELL BEITRANNA TEODAK STANS GOLD STAR ACADE DESINTTINIA HESPERLOC FAVILLEAS	SISSO TREE TOESERT MUSEUM EVEROREEN EIM BARBARA KARST BOUBANNLLEA RED SIRD OF FARADOS WALLYTINE SUSH TEITITE PINE OLENDER DARIO RUELLA MIGAVE GWAT LESPERALDE	24' DOX 15 GAL 5 GAL 5 GAL 5 GAL 5 GAL 5 GAL 5 GAL 5 GAL 5 GAL	28 30 19 18 45 123 91 35 27 30	PILL FW, 129 CAL STATE IN PLACE STATE IN PLACE STATE IN PLACE STATE IN PLACE PLATE AT PLACE			RI I H WE MY REC	CORD DRAWI REBY CERTEY THAT THE RE MADE UNDER MY SUPP KNOWLEDGE AND BELIEF	NG CERTIFICA RECORD DRAWING MEAL PRSWON OR AS NOTED, A	TION	N HEREON THE BEST OF	RE-APPROVAL EXPIRES PINAL COUNTY, PLANNING RE-APPROVAL EXPIRES RE-APPROVED PINAL COUNTY ENGINEER PINAL COUNTY, ENGINEER	& development	Date: Date:
© © **	SMOOTHE DALBERGIA SISSOO PARKINSONIA HYBRID ULMUS PARVIFOLIA SHRUBS BOLGAWWILLEA SP OADBALTNIA PUOLE PRIVA PLENA DELLEA DER RUMA DERWICHTLA MOULLA'S NIR UN OLEADER RULLL ABRUTANIAN TEOCHA STAVIS GOLD STAR ACME DESNETTINIA HEBRITRIACI TUNTERA HEBRITRIACI TUNTERA HEBRITRIACI AVILLA'S S	SISSO TREE TOESERT MUSEUM EVEROSEEN ELM BARBARA KARST BOUBARMILLEA RED SIRO OF FARADOS VALLENTINE SUSH TEITITE PINE OLENDER DARIO RUELLA MARVE GMATTIESTEFALDE YELLOW BELLS	24' BOX 15 GAL 15 GAL 5 GAL 5 GAL 5 GAL 5 GAL 5 GAL 5 GAL 5 GAL 5 GAL 1 GAL 1 GAL	28 30 19 18 48 125 123 91 35 27 30 19 200	911, 410, 129 CAL STATE IN PLACE STATE IN PLACE 914, 410, 780 CAL STATE IN PLACE PLAT AT 800, PLAT AT 800,			RI I H WE MY REC	CORD DRAWI PREBY CENTRY THAT THE MADE UNDER MY SUP KNOWLEDGE AND BELEF	NG CERTIFICA RECORD DRAWING MEAL PRSWON OR AS NOTED, A	TION Surements as show nd are correct to	N HEREON THE BEST OF	RE-APPROVAL EXPIRES PINAL COUNTY, PLANNING RE-APPROVAL EXPIRES RE-APPROVAL EXPIRES PINAL COUNTY ENGINEER PINAL COUNTY, DEPARTME RE-APPROVAL EXPIRES	& DEVELOPMENT	Date: Date: Date:
© © **	SMOOTHE DALISERGIA SISSOO PARCINSONIA EYSRID ULMUS PARVIFOLIA SHRUBS BIOLAMIVALLEA SP OCEALTINA ALCI ERRIVA OCEALTINA ALCI ERRIVA DE INS WOHILA MEQUATA DE INS WOHILA MEQUATA DE INS WOHILA MEQUATA DE INS WOHILA MEQUATA NERVI MOLEMADER ACCENTS ACAVE DESMETTIMIA HESPERIDE PARVIFICIA HESPERIDE PARVIFICIA MULTI-DISERGIA CAPILLARS GROUNDCOVER	SISSO TREE DESERT MUSEUM EVERGREEN ELM BARBARA KARST BOUGAINVILLEA RED SIRD OF INFAUDICE VALLENTIKE SUSH TETTER PROCUENTICE BAR D RELLA VELLOW RELLS AGAVE GWAYF I ESPERADOE YELLOW RELLS DESERT CARPET	24' DOX 15 GAL 5 GAL 5 GAL 5 GAL 5 GAL 5 GAL 5 GAL 5 GAL 1 GAL 1 GAL 1 GAL	28 30 19 18 48 125 125 91 35 27 30 19	911, 410, 129 CAL STATE INFACE 914, 410, MAITTADIX 91, 310, 72 GAL STATE INFACE PLAIF AT 600, PLAIF			RI I H WE MY REC	CORD DRAWI PREBY CENTRY THAT THE MADE UNDER MY SUP KNOWLEDGE AND BELEF	NG CERTIFICA RECORD DRAWING MEAL PRSWON OR AS NOTED, A	TION Surements as show nd are correct to	N HEREON THE BEST OF	RE-APPROVAL EXPIRES PINAL COUNTY, PLANNING RE-APPROVAL EXPIRES RE-APPROVED PINAL COUNTY ENGINEER PINAL COUNTY, ENGINEER	& DEVELOPMENT	Date: Date:
© © **	SMOOTHE DALISERGIA SISSOO PARCINSONIA EYSRID ULMUS PARVIFOLIA SHRUBS BIOLAMIVALLEA SP OCASALITINA ALCI ERRIVA OCASALITINA ALCI ERRIVA DE ENE WOHILA MECULATA DE INSTRUCTIONALITICA INSTRUMENTICA AND STARE ACCENTS ACC	SISSO TREE DESERT MUSEUM EVERGREEN ELM EVERGREEN ELM RED SIRD OF INFAUDICE VALLSTINE' SUSH TETTER PRIVO LEANDER DAR O RUELLA YELLOW BELLS AGAVE GWAT I ESPERALDE YELLOW VICOA REGAL MIST DESERT CARPET BUSH MONNING COMY	24'BOX 15 GAL 5 GAL 5 GAL 5 GAL 5 GAL 5 GAL 5 GAL 5 GAL 1 GAL 1 GAL 1 GAL 1 GAL 1 GAL 1 GAL	28 30 19 18 48 125 123 91 35 27 30 19 200 22 34 27 36	911, 410, 129 CAL STATE IN PLACE 914, 410, MAIT TRUCK 914, 917, 120 CAL 914, 917, 120 CAL 914, 917, 120 CAL 914, 917, 420 CAL 914, 917, 420 CAL 914, 917, 420 CAL 914, 917, 917, 917, 917, 917, 917, 917, 917			RI I H WE MY REC	CORD DRAWI PREBY CENTRY THAT THE MADE UNDER MY SUP KNOWLEDGE AND BELEF	NG CERTIFICA RECORD DRAWING MEAL PRSWON OR AS NOTED, A	TION Surements as show nd are correct to	N HEREON THE BEST OF	RE-APPROVAL EXPIRES PINAL COUNTY, PLANNING RE-APPROVAL EXPIRES RE-APPROVAL EXPIRES PINAL COUNTY ENGINEER PINAL COUNTY, DEPARTME RE-APPROVAL EXPIRES	& DEVELOPMENT	Date: Date: Date:
** **	SMOOTHE DALSERGIA SISSOO PARKINSONIA FYSRID LILMUS PARVIFOLIA SHRUBS BOLGANWALEA SP OCCEANTINA FYSRID DEVENDAMINALEA SP OCEANTINA FALLEA SP OCEANTINA FALLEA SP NIERL MOLEAADER NIERL MOLEAADER ACACH DESNETTIANA HESPERIDE FANFLORA MILLEA BETTRAMAN HESPERIDE FANFLORA MULLEA BETTRAMAN MULLEA BETTRAMAN MULLEA BETTRAMAN ACACH EDESNETTIANA MULLEA BERGIA CAPILARSE GROUNDCOCKER ACACA EDESNETTIANA MULLEA MEDICANDENS CONNOCULUS CHECOLIA DANIANG AULAS RED' BANTANG AULAS RED'	SISSO TREE DESERT MUSEJM EVERGREEN ELM EVERGREEN ELM RED SIRD OF FARADISE VALENTIKE'SJSH TETTER MY OLGANDER VALENTIKE'SJSH TETTER VOLGANDER VELLOW BELLS AGAVE GWAT I LESPERALDE YELLOW BELLS DESERT CARPET SUCH WORNING COCKY RED-AVIANA NEW GOLD LANTANA	24*DOX 15 GAL 5 GAL 5 GAL 5 GAL 5 GAL 5 GAL 5 GAL 5 GAL 1 GAL 1 GAL 1 GAL 1 GAL	28 30 19 18 48 125 123 91 35 27 30 19 200 27 34 75 103	911.4 W. 129 CAL STATE IN PLACE STATE IN PLACE 91.4 W. MILLIT STOKK 91.3 W. 75 CAL STARE IN PLACE PLATE AT 8 CA. PLATE AT 8 CA.			RI I H WE MY REC	CORD DRAWI PREBY CENTRY THAT THE MADE UNDER MY SUP KNOWLEDGE AND BELEF	NG CERTIFICA RECORD DRAWING MEAL PRSWON OR AS NOTED, A	TION Surements as show nd are correct to	N HEREON THE BEST OF	RE-APPROVAL EXPIRES PINAL COUNTY, PLANNING RE-APPROVAL EXPIRES RE-APPROVAL EXPIRES PINAL COUNTY ENGINEER PINAL COUNTY, PLANNING PINAL COUNTY, PLANNING	& DEVELOPMENT	Date: Date: Date: Date:
** **	SMOOTHE DALISERGIA SISSOO PARCINSONIA EYSRID ULMUS PARVIFOLIA SHRUBS BIOLAMIVALLEA SP OCASALITINA ALCI ERRIVA OCASALITINA ALCI ERRIVA DE ENE WOHILA MECULATA DE INSTRUCTIONALITICA INSTRUMENTICA AND STARE ACCENTS ACC	SISSO TREE DESERT MUSEUM EVERGREEN ELM EVERGREEN ELM RED SIRD OF INFAUDICE VALLSTINE' SUSH TETTER PRIVO LEANDER DAR O RUELLA YELLOW BELLS AGAVE GWAT I ESPERALDE YELLOW VICOA REGAL MIST DESERT CARPET BUSH MONNING COMY	24'BOX 15 GAL 5 GAL 5 GAL 5 GAL 5 GAL 5 GAL 5 GAL 5 GAL 1 GAL 1 GAL 1 GAL 1 GAL 1 GAL 1 GAL	28 30 19 18 48 125 123 91 35 27 30 19 200 22 34 27 36	911, 410, 129 CAL STATE IN PLACE 914, 410, MAIT TRUCK 91, 310, 72 GAL STATE IN PLACE 91, 311, 72 GAL STATE IN PLACE PLANT AT 900, PLANT AT 900,			RI I H WE MY REC	CORD DRAWI PREBY CENTRY THAT THE MADE UNDER MY SUP KNOWLEDGE AND BELEF	NG CERTIFICA RECORD DRAWING MEAL PRSWON OR AS NOTED, A	TION Surements as show nd are correct to	N HEREON THE BEST OF	RE-APPROVAL EXPIRES PINAL COUNTY, PLANNING RE-APPROVAL EXPIRES RE-APPROVAL EXPIRES PINAL COUNTY ENGINEER PINAL COUNTY, DEPARTME RE-APPROVAL EXPIRES	& DEVELOPMENT	Date: Date: Date:
a⊗000 ***• •	SMOOTHE DALSERGIA SISSOO PARKINSONIA FYSRID LILMUS PARVIFOLIA SHRUBS BOLGANWALEA SP OCCEANTINA FYSRID DEVENDAMINALEA SP OCEANTINA FALLEA SP OCEANTINA FALLEA SP NIERL MOLEAADER NIERL MOLEAADER ACACH DESNETTIANA HESPERIDE FANFLORA MILLEA BETTRAMAN HESPERIDE FANFLORA MULLEA BETTRAMAN MULLEA BETTRAMAN MULLEA BETTRAMAN ACACH EDESNETTIANA MULLEA BERGIA CAPILARSE GROUNDCOCKER ACACA EDESNETTIANA MULLEA MEDICANDENS CONNOCULUS CHECOLIA DANIANG AULAS RED' BANTANG AULAS RED'	SISSO TREE TESSET MUSEUM EVEROREEN ELM EVEROREEN ELM BARBAN KARST BOUGHMULLEA RED BRID OF FARADER VALLMINE SUBH TETTER PRO-DEANDER DARO RUELLA YELLOW BELLS AGAVE GWATT LESPERALDE YELLOW MOCA REGALMIST DESERT CARPET BUBH MONNING COMP NEW COLD LINTANA NEW COLD LINTANA	24'BOX 15 GAL 5 GAL 5 GAL 5 GAL 5 GAL 5 GAL 5 GAL 5 GAL 1 GAL 1 GAL 1 GAL 1 GAL 1 GAL 1 GAL	28 30 19 18 48 125 123 91 35 27 30 19 200 27 34 75 103	911, 410, 129 CAL STATE IN PLACE 914, 410, MAIT TRUCK 91, 310, 72 GAL STATE IN PLACE 91, 311, 72 GAL STATE IN PLACE PLANT AT 900, PLANT AT 900,			RI I H WE MY REC	CORD DRAWI PREBY CENTRY THAT THE MADE UNDER MY SUP KNOWLEDGE AND BELEF	NG CERTIFICA RECORD DRAWING MEAL PRSWON OR AS NOTED, A	TION Surements as show nd are correct to	N HEREON THE BEST OF	RE-APPROVAL EXPIRES PINAL COUNTY, PLANNING RE-APPROVAL EXPIRES RE-APPROVAL EXPIRES PINAL COUNTY ENGINEER PINAL COUNTY, PLANNING PINAL COUNTY, PLANNING	& DEVELOPMENT	Date: Date: Date: Date: Date: Date:
₩	SMOOTHE DALSERGIA SISSOO PARKINSONIA EYSRID LILMUS PARVIFOLIA SHRUBS DOLGANIVALEA SP OCCASALTINA AJUCI ERRIVA OCEALTINA AJUCI ERRIVA DE ELEVICANI ANCULATA NERVIMA UCEALDER RUELL ABRITCANIVA TEOCAM STANS GOLD STAR ACCORDISTINATION HESPERALOC FUNITERA HESPERALOC FUNITERA HESPERALOC FUNITERA MUNICENSIGNA CAPILLARS COUNDOCOVER ACCORDISTINATION LANTANG AUXAL SPECT	SISSO TREE TESSET MUSEUM EVEROREEN ELM EVEROREEN ELM BARBAN KARST BOUGHMULLEA RED BRID OF FARADER VALLMINE SUBH TETTER PRO-DEANDER DARO RUELLA YELLOW BELLS AGAVE GWATT LESPERALDE YELLOW MOCA REGALMIST DESERT CARPET BUBH MONNING COMP NEW COLD LINTANA NEW COLD LINTANA	24'BOX 15 GAL 5 GAL 5 GAL 5 GAL 5 GAL 5 GAL 5 GAL 5 GAL 1 GAL 1 GAL 1 GAL 1 GAL 1 GAL 1 GAL	28 30 19 18 48 125 125 125 125 125 125 125 19 200 27 34 475 103 5F. 80,111 S.=	911. 4 (M. 129 CAL STATE IN FLACE 91. 4 (M. MALTICUIK 91. 3 (M. 70 CAL STATE IN FLACE PLAIF AT BOOL PLAIF AT BOOL			RI I H WE MY REC	CORD DRAWI PREBY CENTRY THAT THE MADE UNDER MY SUP KNOWLEDGE AND BELEF	NG CERTIFICA RECORD DRAWING MEAL PRSWON OR AS NOTED, A	TION Surements as show nd are correct to	N HEREON THE BEST OF	RE-APPROVAL EXPIRES PINAL COUNTY, PLANNING RE-APPROVAL EXPIRES RE-APPROVAL EXPIRES PINAL COUNTY ENGINEER PINAL COUNTY, PLANNING PINAL COUNTY, PLANNING	& DEVELOPMENT BY: ENT OF PUBLIC WORKS & DEVELOPMENT	Date: Date: Date: Date: Date: Date:
a⊗000 ***• •	SMOOTHE DALSERGIA SISSOO PARKINSONIA EYSRID ULMUS PARVIFOLIA SHRUBS BIOLAMIVALLEA SP OKABALINIA ALOL ERRIVA OKABALINIA ALOL ERRIVA DE ENEVOHILA MECULATA NERVI OLGAN STANS GOLD STAR ACCENTS A	SISSO TREE TOESERT MUSEUM EVEROREEN ELM EVEROREEN ELM BARBARA KARST BOURDARDEE VALETIREE BUSH TEITIE PINC OLEANDER DATIO RULLA MED SIRIO CERTALDE GRAFT IESTEFALDE YELLOW BELLS TEITIE PINC OLEANDER GRAFT IESTEFALDE YELLOW NUCCA REGAL MIST DESERT CARPET BUSH MONING CLONY NEW AND I MISTAINA HYDROSEED BERMUCA	24° DOX 15 GAL 5 GAL 5 GAL 5 GAL 5 GAL 5 GAL 5 GAL 5 GAL 1 GAL 1 GAL 1 GAL 1 GAL 1 GAL 1 GAL	28 30 19 18 48 125 123 91 35 27 30 27 30 19 200 22 34 47 5 103 14,100 SF. 80,111 S = 80,111 S =	911, 410, 129-20L STATE INFLACE STATE INFLACE 914, 310, 78: 201, STATE INFLACE PLANT AT BOOL PLANT AT BOOL			RI I H WE MY REC	CORD DRAWI PREBY CENTRY THAT THE MADE UNDER MY SUP KNOWLEDGE AND BELEF	NG CERTIFICA RECORD DRAWING MEAL PRSWON OR AS NOTED, A	TION Surements as show nd are correct to	N HEREON THE BEST OF	RE-APPROVAL EXPIRES PINAL COUNTY, PLANNING RE-APPROVAL EXPIRES RE-APPROVAL EXPIRES PINAL COUNTY ENGINEER PINAL COUNTY, PLANNING PINAL COUNTY, PLANNING	BY: BY: ENT OF PUBLIC WORKS B DEVELOPMENT COVER SHEE	Date: Date: Date: Date: Date: Date: T
₩	SMOOTHE DALSERGIA SISSOO PARKINSONIA HYSRID ULMUS PARVIFOLIA SHRUBS DOCAMIVALLEA SP ORGANIVALLEA SP ORGANIVALLEA SP ORGANIVALLEA SP ORGANIVA SIGLE STAR ACCENTS ACCENTS ACCENTS ACCENTS ACCENTS ACCENTS ACCENTS ACCENTS ACCENTS ACCENTS ACCENTS ACCENTS ACCENTS ACCENTS CONCEVUES ACCENTS ACCENTS ACCENTS ACCENTS CONCEVUES ACCENTS AC	SISSO TREE TOESERT MUSEUM EVEROREEN ELM EVEROREEN ELM BARBARA KARST BOURDARDEE VALETIREE BUSH TEITIE PINC OLEANDER DATIO RULLA MED SIRIO CERTALDE GRAFT IESTEFALDE YELLOW BELLS TEITIE PINC OLEANDER GRAFT IESTEFALDE YELLOW NUCCA REGAL MIST DESERT CARPET BUSH MONING CLONY NEW AND I MISTAINA HYDROSEED BERMUCA	24'BOX 15 GAL 5 GAL 5 GAL 5 GAL 5 GAL 5 GAL 5 GAL 5 GAL 1 GAL 1 GAL 1 GAL 1 GAL 1 GAL 1 GAL	28 30 19 18 48 125 125 125 125 125 125 125 19 200 27 34 475 103 5F. 80,111 S.=	911. 4 (M. 129 CAL STATE IN FLACE 91. 4 (M. MALTICUIK 91. 3 (M. 70 CAL STATE IN FLACE PLAIF AT BOOL PLAIF AT BOOL			RI I H WE MY REC	CORD DRAWI PREBY CENTRY THAT THE MADE UNDER MY SUP KNOWLEDGE AND BELEF	NG CERTIFICA RECORD DRAWING MEAL PRSWON OR AS NOTED, A	TION Surements as show nd are correct to	N HEREON THE BEST OF	RE-APPROVAL EXPIRES PINAL COUNTY, PLANNING RE-APPROVAL EXPIRES RE-APPROVAL EXPIRES PINAL COUNTY ENGINEER PINAL COUNTY, PLANNING PINAL COUNTY, PLANNING	BY: BY: ENT OF PUBLIC WORKS B DEVELOPMENT COVER SHEE	Date: Date: Date: Date: Date: Date:
₩	SMOOTHE DALSERGIA SISSOO PARKINSONIA EYSRID ULMUS PARVIFOLIA SHRUBS BIOLAMIVALLEA SP OKABALINIA ALOL ERRIVA OKABALINIA ALOL ERRIVA DE ENEVOHILA MECULATA NERVI OLGAN STANS GOLD STAR ACCENTS A	SISSO TREE TESSERT MUSEUM EVERGREEN ELM EVERGREEN ELM BARBARA KARST BOUGHMALLEA RED SIRD OF PARADEE VALLMINE: SUBH TETTER PROCUENTIE: BARBA MARST BOUGHA YELLOW BELLS AGAVE GWATHESPERALDE YELLOW MOLA REGAL MIST DESERT CARPET BUBH MONNING COMM NEW COLD LANTANA NEW COLD LANTANA NEW COLD LANTANA NEW COLD LANTANA NEW COLD LANTANA NEW COLD LANTANA	24° DOX 15 GAL 5 GAL 5 GAL 5 GAL 5 GAL 5 GAL 5 GAL 5 GAL 1 GAL 1 GAL 1 GAL 1 GAL 1 GAL 1 GAL	28 30 19 18 48 125 123 91 35 27 30 19 200 22 34 475 103 14,100 SF. 80,111 S = 80,111 S = 80,111 S =	911. 4 (M. 129 CAL STATE IN FLACE 91. 4 (M. MALTICUIK 91. 3 (M. 70 CAL STATE IN FLACE PLAIF AT BOOL PLAIF AT BOOL			RI I H WE MY REC	CORD DRAWI PREBY CENTRY THAT THE MADE UNDER MY SUP KNOWLEDGE AND BELEF	NG CERTIFICA RECORD DRAWING MEAL PRSWON OR AS NOTED, A	TION Surements as show nd are correct to	N HEREON THE BEST OF	RE-APPROVAL EXPIRES PINAL COUNTY, PLANNING RE-APPROVAL EXPIRES RE-APPROVAL EXPIRES PINAL COUNTY, PLANNING PINAL COUNTY, PLANNING	BY: BY: ENT OF PUBLIC WORKS B DEVELOPMENT COVER SHEE	Date: Date: Date: Date: Date: Date: Date: Date:
	SMOOTHE DALSERGIA SISSOO PARCINSONIA EYSRID ULMUS PARVIFOLIA SHRUBS BIOLAMIVALLEA SP OCASALITINA ALDI ERRIVA OCASALITINA ALDI ERRIVA DELLA DRITTCHANNA TEOCAM STANS GOLD STAR ACCENTS	SISSO TREE DESERT MUSEUM EVEROREEN ELM EVEROREEN ELM BARBIAN KARST BOLDANMILLEA RED 3RD OF FARADISE WALLYINE SUBH TETTE PROCLEMACER DARIO RUELLA YELLOW BELLS GWAY TESPERALDE YELLOW MUCCA REGALMIST DESERT CARPET USB WORD LINTANA NEW COLD LINTANA	24*DOX 15 GAL 15 GAL 5 GAL 5 GAL 5 GAL 5 GAL 5 GAL 5 GAL 5 GAL 1 GAL 5 GAL 6 GAL 5 GAL 6 GAL 7 GAL	28 30 19 18 48 125 123 91 35 27 30 19 200 22 34 475 103 14,100 SF. 80,111 S = 80,111 S = 80,111 S =	911. 4 (M. 129 CAL STATE IN FLACE 91. 4 (M. MALTICUIK 91. 3 (M. 70 CAL STATE IN FLACE PLAIF AT BOOL PLAIF AT BOOL			RI I H WE MY REC	CORD DRAWI PREBY CENTRY THAT THE MADE UNDER MY SUP KNOWLEDGE AND BELEF	NG CERTIFICA RECORD DRAWING MEAL PRSWON OR AS NOTED, A	TION Surements as show nd are correct to	N HEREON THE BEST OF	RE-APPROVAL EXPIRES PINAL COUNTY, PLANNING RE-APPROVAL EXPIRES RE-APPROVAL EXPIRES PINAL COUNTY, PLANNING PINAL COUNTY, PLANNING	BY: BY: ENT OF PUBLIC WORKS B DEVELOPMENT COVER SHEE	Dete: Dete: Dete: Dete: Dete: Dete: Texts Dete: Texts Dete: Texts Dete: Texts

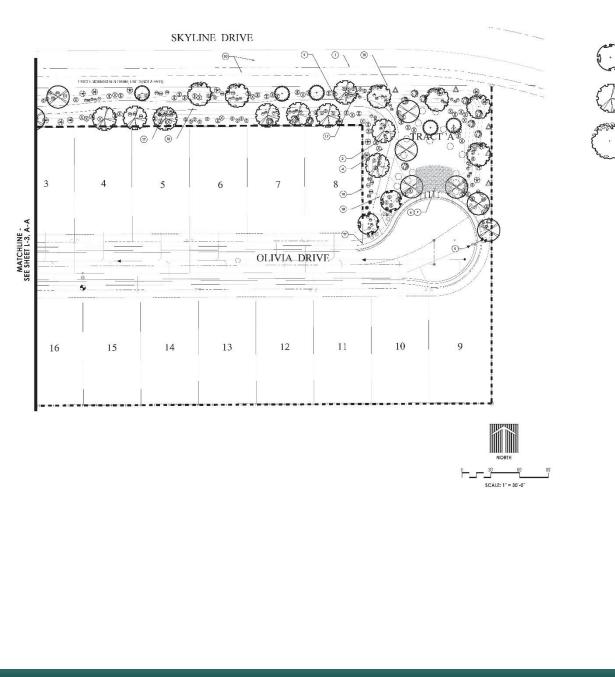
Exclusively Available

Jeff Beach| (602) 553-4120| jbeach@hogangroupaz.comKevin Hogan| (602) 553-4115| khogan@hogangroupaz.comJim Tipton| (602) 553-4110| jtipton@hogangroupaz.com



Exclusively Available

Jeff Beach	(602) 553-4120	jbeach@hogangroupaz.com
Kevin Hogan	(602) 553-4115	khogan@hogangroupaz.com
Jim Tipton	(602) 553-4110	jtipton@hogangroupaz.com



PLOTTEX CLORDEN ON THIS CRAMING AND AND AND E

BOL	BOTANICAL NAME TREES	COMMON NAME	SIZE	J.	PIN	NΛC IGN, I	LE
	BAUHINIA VARIEGATA	PURPLE ORCHID TREE	15 GAL.	d	DES	IGN, I	NC
3	CAESALPINIA CACALACO 'SMCOTHIE'	THORNLESS CASCALOTE	15 GAL	ц Р.	1048 2	V. 44th S A Phoenix, AN	itreet
	DALBERGIA SISSOO	SISSO TREE	24" BOX		Suite 200 Ofm(SH2)9	A Phoenix, &	85008 962-8686
)	PARKINSONIA HYBRID	'DESERT MUSEUM'	15 GAL		91	(
Y	ULMUS PARVIFOLIA	EVERGREEN ELM	15 GAL			ENERGY ST	
	SHRUBS				1	CONA US	/
	BOUGAINVILLEA SP.	BARBARA KARST BOUGAINVILLEA	5 GAL				
Ð	CAESALPINIA PULCHERRIMA	RED BIRD OF PARADISE	5 GAL				1
0	EREMOPHILA MACULATA NERIUM OLEANDER	VALENTINE' BUSH PETITE PINK' OLEANDER	5 GAL 5 GAL				A1
Ð	RUELLIA BRITTONIANA	BARIO RUFI LIA	5 GAL 5 GAI				,×
1	TECOMA STANS 'GOLD STAR'	YELLOW BELLS	5 GAL				5
100	ACCENTS						inal County, Az
*	AGAVE DESMETTIANA	AGAVE	5 GAL				0
**	HESPERALOE FUNIFERA	GIANT HESPERALOE	5 GAL				Ē.
ø	HESPERALOE PARVIFLORA	YELLOW YUCCA	1 GAL				-
Θ	MUHLENBERGIA CAPILLARIS	REGAL MIST	1 GAL				
	GROUNDCOVER						
0	ACACIA REDOLENS	DESERT CARPET	1 GAL				
0	CONVOLVULUS CNEORUM	BUSH MORNING GLORY RED LANTANA	1 GAL 1 GAL				
23	LANTANA 'DALLAS RED' LANTANA 'NEW GOLD'	NEW GOLD LANTANA	1 GAL				
-	TURF	HYDROSEED BERMUDA					
	TURF	HYDRUSEED BERMUDA					
	INERT GROUNDCOVER	L					
	DECOMPOSED GRANITE	MATCH SKYLINE R.O.W. D.G.					
E.	RIP RAP- ANGULAR	SEE CML PLANS	4"-6"				
14.11	RIP RAP- ANGULAR						
1 2 21	CONCRETE HEADER	PLAIN CONCRETE	6" W X 4' HT.				
A	CONCRETE HEADER	PLAIN CONCRETE LY WITH THE LATEST AMENDED SERY ASSOCIATION-RECOMMENDED CTION 1903(6) (a) ZONING CODE.	6" W X 4' HT.			0	
2	CONCRETE HEADER NOTE: ALL TREES SHALL COMP EDITION OF THE 'ARIZONA NUR TREE SPECIFICATIONS' SEE SE ANTING KEY NO PROPERTY LINE / RIGHT OF WAY L	PLAIN CONCRETE LY WITH THE LATEST AMENDED SERY ASSOCIATION-RECOMMENDED CTION 1963(8) (a) ZONING CODE.	6" W X 4' HT.			0le	
)	CONCRETE HEADER NOTE: ALL TREES SHALL COMP EDITION OF THE 'ARIZONA NUR! TREE SPECIFICATIONS'. SEE GE ANTING KEY NO PROPERTY LINE / RIGHT OF WAY L DECOMPOSED GRANTE IN ALL PU	PLAIN CONCRETE LY WITH THE LATEST AMENDED SEEVE ASSOCIATION RECOMMENDED THOM ISSIGN (a) ZONING CODE. TOTES INE WITING AREAS	6" W X 4' HT.			GIO	
)	CONCRETE HEADER NOTE: ALL TREES SHALL COMP EDITION OF THE 'ARIZONA NUR! TREE SPECIFICATIONS'. SEE GE ANTING KEY NO PROPERTY LINE / RIGHT OF WAY L DECOMPOSED GRANTE IN ALL PU	PLAIN CONCRETE LY WITH THE LATEST AMENDED SERY ASSOCIATION-RECOMMENDED CTION 1963(8) (a) ZONING CODE.	6" W X 4' HT.			AGIO	
)	CONCRETE HEADER NOTE: ALL TREES SHALL COMP EDITION OF THE 'ARIZONA NUR! TREE SPECIFICATIONS'. SEE GE ANTING KEY NO PROPERTY LINE / RIGHT OF WAY L DECOMPOSED GRANTE IN ALL PU	PLAIN CONCRETE LY WITH THE LATEST AMENDED SERVY ASSOCIATION RECOMMENDED TOTON 1909(16) ZONING CODE. TTON 1909(16) ZONING CODE. TTON 1909(16) ZONING CODE. NE NE NE NITING AREAS LENT PER COUNTY REQUIREMENTS	6" W X 4' HT.			AGIO	
	CONCRETE HEADER NOTE: ALL TREES SHALL COMP EDITION OF THE YARZONA NUR TREE SPECIFICATIONS'S SEE SE ANTING KEY NO PROPERTY LINE / RIGHT OF WAY L DECOMPOSED GRANTE IN ALL PU SIGHT VISIBILITY TRIANGLE EASEM	PLAIN CONCRETE LY WITH THE LATEST AMENOED SERV ASSOCIATION RECOMMENDED CITION 1903(8) (a) 20NING CODE. TES NE WITING AREAS IEMT FER COUNTY REQUIREMENTS VIL ENG, PLANS.	6" W X 4' HT.		7	LAGIO	
	CONCRETE HEADER NOTE: ALL TREES BHALL COMP EDITION OF THE ARBZINA INST TREE SPECIFICATIONS' SEE SE ANTING KEY NO PROPERTY LINE / RIGHT OF WAY L DECOMPOSED GRANTE IN ALL PL SIGHT VISIBLITY TRIANGLE EASE STORWWATER RETENTION SEE CI	PLAIN CONCRETE LY WITH THE LATEST AMENOED SERV ASSOCIATION RECOMMENDED CITION 1903(8) (a) 20NING CODE. TES NE WITING AREAS IEMT FER COUNTY REQUIREMENTS VIL ENG, PLANS.	6" W X 4' HT.		AN	ILLAGIO	
22222	CONCRETE HEADER NOTE: ALL TREES BHALL COMP EDITION OF THE ARAZINA UNIT TREE SPECIFICATIONS'. SEE SE ANTING KEY NOS PROPERTY LINE / RIGHT OF WAY L DECOMPOSED GRANTE IN ALL PU SIGHT VISIBILITY TRIANGLE EASEN STORWATTE RETENTION. SEE OF FIRE HYDRANT - NO PLANT MATER	PLAIN CONCRETE (*) WITH THE LATEST ABLEVED SERV ASSOCIATION-RECOMMENDED CTION 1958(9) (6) ZOWING CODE: TTES INE WITING AREAS IENT FER COUNTY REQUIREMENTS VIL ENS, PLANS, IAU WITHIN 3'	6" W X 4' HT.		LAN	/ILLAGIO	
	CONCRETE HEADER NOTE: ALL TREES BHALL COMP EDITION OF THE ARIZONA MURI TIREE SPECIFICATIONS': SEE GE ANTING KEY NO PROPERTY LINE / RIGHT OF WAY L DECCMPOSED GRANTE IN ALL PL SIGHT VISIBLITY TRIANGLE EASEN STORWMATER RETENTION SEE CI FIDE HYDRAT. NO PLANT MATER RIP RAP. SEE GIVIL ENG PLANS.	PLAIN CONCRETE (*) WITH THE LATEST ABLEVED SERV ASSOCIATION-RECOMMENDED CTION 1958(9) (6) ZOWING CODE: TTES INE WITING AREAS IENT FER COUNTY REQUIREMENTS VIL ENS, PLANS, IAU WITHIN 3'	6" W X 4' HT.		E PLAN	VILLAGIO	
	CONCRETE HEADER NOTE: ALL TREES PHALL COMP EDITION OF THE "ARD/ONA NATE TREE SPECIFICATIONS". SEE SE ANDING KEY NOS PROPERTY LINE / RIGHT OF WAY L DECOMPOSED GRANTE IN ALL PU SIGHT VISIBLITY TRIANGLE ASBE STORWWATER RETENTION. SEE OL IRIE HYDRANT. NO PLANT MATER RIP PAP. SEE ONL LING. FLANS. DRAINAGE STRUCTURE. SEE CIVIL	PLAIN CONCRETE LY WITH THE LATEST AILENDED SERVY ASSOCIATION RECOMPOSED CITION 1903(8) (a) 200 INS CODE. TES NE WITHOG AREAS IENT FER COUNTY REQUIREMENTS VIL ENG, PLANS. ALL WITHIN 3' ENG, PLANS.	6" W X 4' HT.		PE PLAN	VILLAGIO	
	CONCRETE HEADER NOTE: ALL TREES BHALL COMP EDITION OF THE MAZCHAN MER TREE SPECIFICATIONS'. SEE SE ANTING KEY NOS PROPERTY LINE / RIGHT OF WAY L DECOMPOSED GRANTE IN ALL PU SIGHT VISIBILITY TRIANGLE EASEA STORWATER RETENTION SEC OF FIRE HYDRANT - NO PLANT MATER RIP RAP, SEE OTUL ENS. FLANS. DRAINAGE STRUCTURE. SEE OTUL DRAINAGE STRUCTURE. SEE OTUL DRAINAGE STRUCTURE. SEE OTUL DRAINAGE STRUCTURE. SEE OTUL ENTRY MONUMENT. SEE SHEET L-	PLAIN CONCRETE LY WITH THE LATEST AILENDED SERVY ASSOCIATION RECOMPOSED CITION 1903(8) (a) 200 INS CODE. TES NE WITHOG AREAS IENT FER COUNTY REQUIREMENTS VIL ENG, PLANS. ALL WITHIN 3' ENG, PLANS.	6" W X 4' HT.		APE PLAN	A VILLAGIO	۵
CONTRACTION OF THE CONTRACT	CONCRETE HEADER NOTE: ALL TREES BHALL COMP EDITION OF THE SPECIFICATIONS': SEE SE ANTING KEY NOS PROPERTY LINE / RIGHT OF WAY L DECOMPOSED GRANTE IN ALL PU SIGHT VISIBILITY TRIANGLE EASEN STORWATTER RETENTION SEEC FIRE HYDRANT - NO PLANT MATER RIP RAP. SEE CIVIL ENA. PLANS. DRAINAGE STRUCTURE: SEE CIVIL SIDEWALK, SEE CIVIL PLANS IDEWALK, SEE CIVIL PLANS	PLAIN CONCRETE LY WITH THE LATEST ANELVOOD SETUY ASSOCIATION RECOMMENDED GTION 1993(6) (a) 20NING CODE: TTES UNTING AREAS WITHING AREAS WILLENS PLANS, ALL WITHIN 3' ENG, PLANS,	6" W X 4' HT.		CAPE PLAN	LA VILLAGIO	rive
12/3/4/5/6/2/2/2/0/1	CONCRETE HEADER NOTE: ALL TREES BHALL COMP EDITION OF THE MAIZONA MUR TITELE SPECIFICATIONS' SEE GE ANTING KEY NOS PROPERTY LINE / RIGHT OF WAY L DECOMPOSED GRANTE IN ALL PU SIGHT VISIBLITY TRIANGLE EASEN STORWAYER RETENTION SEE OU FIRE HYDRWT - NO PLANT MATER RIP RAP, SEE GYLL ENG, PLANS, DRAINAGE STRUCTURE, SEE COLL SIDEWALK, SEE GYLL PLANS DRAINAGE STRUCTURE, SEE COLL SIDEWALK, SEE GYLL PLANS DRAINAGE STRUCTURE, SEE CHIL SIDEWALK, SEE GYLL PLANS DRAINAGE STRUCTURE, SEE CHIL SIDEWALK, SEE GYLL PLANS DRAINAGE STRUCTURE, SEE CHIL SIDEWALK, SEE GYLL PLANS DRAINAGE STRUCTURE, SEE CHIL WALL LAYOUT, SEE SHEET LG WALL LAYOUT, SEE SHEET LG	PLAIN CONCRETE LY WITH THE LATEST ANELVOOD SETUY ASSOCIATION RECOMMENDED GTION 1993(6) (a) 20NING CODE: TTES UNTING AREAS WITHING AREAS WILLENS PLANS, ALL WITHIN 3' ENG, PLANS,	6" W X 4' HT.		DSCAPE PLAN	LLA VILLAGIO	s Drive
12)(1)(1)(1)(1)(1)(1)(1)(1)(1)(1)(1)(1)(1)	CONCRETE HEADER NOTE: ALL TREES BYALL COMP EDITION OF THE VARIZONA NET TREE SPECIFICATIONS': SEE SE ANTING KEY NOC PROPERTY LINE / RIGHT OF WAY L DECOMPOSED GRANTE IN ALL PU SIGHT VISBLITY TRIANSLE EASEN SIGHT VISBLITY TRIANSLE EASEN SIGHT VISBLITY TRIANSLE DASEN STORMWATER RETENTION SEE OF RIP HYDPATT - NO PLANT MATER RIP RAP SEE GYALL PLANS ENTRY MONUMENT. SEE SHEET L- WAALL LAYOUT. SEE SHEET L- WAALL LAYOUT. SEE SHEET L- WAALL LAYOUT. SEE SHEET L- WAALL LAYOUT. SEE SHEET L- BUR SEE GYALL END FLANS.	PLAIN CONCRETE LY WITH THE LATEST ANELVOOD SETUY ASSOCIATION RECOMMENDED GTION 1993(6) (a) 20NING CODE: TTES UNTING AREAS WITHING AREAS WILLENS PLANS, ALL WITHIN 3' ENG, PLANS,	6" W X 4' HT.		NDSCAPE PLAN	ELLA VILLAGIO	ine Drive
1234567389211213	CONCRETE HEADER NOTE: ALL TREES BHALL COME DETITION OF THE MADZION NUT TREE SPECIFICATIONS' SEE SE ANTING KEY NOS PROPERTY LINE / RIGHT OF WAYL DECOMPOSED GRAINTE IN ALL PL SIGHT VISIBULTY TRANSLE EASEN STORWATER RETENTION SEC OF HIRE HYDRANT - NO PLANT MATER RIP RAP SEE OVIL ENS THANS DEVINY MONUMENT. SEE SHEET L- WALL LAVOUT SEE SHEET L- WALL LAVOUT SEE SHEET L- ONICRETE HEADER SEE SHEET L- DUE SEE OVIL ENS PLANS.	PLAIN CONCRETE LY WITH THE LATEST AMENOED SERVY ASSOCIATION RECOMMENCED CITION 1903(6) (a) 20NING CODE CITION 1903(6) (a) 20NING CODE CITION 1903(6) (a) 20NING CODE CITION 1903(6) (a) 20NING CODE LEAST AND COMPANY AND CODE LEAST	6" W X 4' HT.		ANDSCAPE PLAN	SELLA VILLAGIO	cyline Drive
12/2)(2)(2)(2)(2)(2)(2)(2)(2)(2)(2)(2)(2)(2	CONCRETE HEADER NOTE: ALL TREES BYALL COMP EDITION OF THE VARIZONA NET TREE SPECIFICATIONS': SEE SE ANTING KEY NOC PROPERTY LINE / RIGHT OF WAY L DECOMPOSED GRANTE IN ALL PU SIGHT VISBLITY TRIANSLE EASEN SIGHT VISBLITY TRIANSLE EASEN SIGHT VISBLITY TRIANSLE DASEN STORMWATER RETENTION SEE OF RIP HYDPATT - NO PLANT MATER RIP RAP SEE GYALL PLANS ENTRY MONUMENT. SEE SHEET L- WAALL LAYOUT. SEE SHEET L- WAALL LAYOUT. SEE SHEET L- WAALL LAYOUT. SEE SHEET L- WAALL LAYOUT. SEE SHEET L- BUR SEE GYALL END FLANS.	PLAIN CONCRETE LY WITH THE LATEST AMENOED SERVY ASSOCIATION RECOMMENCED CITION 1903(6) (a) 20NING CODE CITION 1903(6) (a) 20NING CODE CITION 1903(6) (a) 20NING CODE CITION 1903(6) (a) 20NING CODE LEAST AND COMPANY AND CODE LEAST	6" W X 4' HT.		LANDSCAPE PLAN	BELLA VILLAGIO	Skyline Drive
12334567878791212121212121	CONCRETE HEADER NOTE: ALL TREES BHALL COME DETITION OF THE MADZION NUME TREE SPECIFICATIONS' SEE SE ANTING KEY NO PROPERTY LINE / RIGHT OF WAYL DECOMPOSED GRAINTE IN ALL PL SIGHT VISIBULTY TRANSLE EASEN STORWAATER RETENTION SEC OF HIRE HYDRANT - NO PLANT MATER RIP RAP SEE OVIL ENS THANS DANIAGE STRUCTURE SEE OVIL SIDEWALK, SEE OVIL THAN ENTRY MONUMENT. SEE SHEET L- WALL LAVOUT SEE SHEET L- WALL LAVOUT SEE SHEET L- ONICRETE HEADER SEE SHEET L- DUE SEE OVIL ENS PLANS.	PLAIN CONCRETE LY WITH THE LATEST AMENOED SERVY ASSOCIATION RECOMMENCED CITION 1903(6) (a) 20NING CODE CITION 1903(6) (a) 20NING CODE CITION 1903(6) (a) 20NING CODE CITION 1903(6) (a) 20NING CODE LEAST AND COMPANY AND CODE LEAST	6" W X 4' HT.		LANDSCAPE PLAN	BELLA VILLAGIO	Skyline Drive
(1)2)3)4)5)6)78)6)2)2)2)2)2)2)2)2)2)2)2)2)2)2)2)2)2)2)	CONCRETE HEADER NOTE: ALL TREES SHALL COMP EDITION OF THE MAZCHAN INF TREE SPECIFICATIONS'. SEE SE ANTING KEY NOS PROPERTY LINE / RIGHT OF WAY L DECOMPOSED GRANTE IN ALL PU SIGHT VISIBILITY TRIANGLE EASEN STORWARTER RETENTION, SEC OF FIRE HYDRANT - NO PLANT MATER RIP RAP, SEE GYUL ENS, FLANS. DRAINAGE STRUCTURE. SEE CYUL STORWARTER ECT UN ENS PARTY MONUMENT. SEE SHEET L- WALL LAYOUT. SEE SHEET L-3 CONCRETE HEADER. SEE SHEET L- PLIE SEE GYUL ENS, FLANS. ACCESSIBLE RAMP. SEE GYUL ENS.	PLAIN CONCRETE LY WITH THE LATEST AMENOPO SERVY ASSOCIATION RECOMMENDED CITION 1903(9) (a) 2001/ING CODE. TEES INE WITHING AREAS ENGT FER COUNTY REQUIREMENTS VIL ENG, PLANS, AL WITHIN 3' ENG, PLANS, 4 41, DETAIL M.	6" W X 4' HT.		LANDSCAPE PLAN	BELLA VILLAGIO	skyline Drive
(1)2)3)4)5)6)7)8)7)8)(1)(1)(1)(1)(1)(1)(1)(1)(1)(1)(1)(1)(1)	CONCRETE HEADER NOTE: ALL TREES BHALL COME EDITION OF THE ARBZINA INST TREE SPECIFICATIONS' SEE SE ANTING KEY NOC PROPERTY LINE / RIGHT OF WAY L DECOMPOSED GRANTE IN ALL PU SIGHT VISIBLITY TRANSLE EASEN STORWATER RETENTION SEE OF FIRE HYDRAIT - NO PLANT MATER RIP RAP, SEE GVIL ENG, PLANS DANIAGE STRUCTURE: SEE GVIL SIDEWALK, SEE GVIL PLANS ENTRY WOOJUMENT. SEE SHEET L- WALL LAYOUT. SEE SHEET L- WALL LAYOUT. SEE SHEET L- ULD SEE GVIL ENG, PLANS CONCRETE HEADER: SEE SHEET L- ULD SEE GVIL ENG, PLANS. CURB, SEE GVIL ENG, PLANS. CURB, SEE GVIL ENG, PLANS. ACCESSIBLE FAMP. SEE GVIL ENG LANDSCAPE WATER METER: BACKFLOW PREVENTER: SCREEN	PLAIN CONCRETE LY WITH THE LATEST ALEXORD SERVY ASSOCIATION RECOMPOSED CITION 1903(8) (a) 20NING CODE. TES INE WITH SERVICE AND A CONTRACTOR WITH AND A CONTRACTOR PLANS. P 11, DETAIL M. PLANS. WITH SHRUBS.	6" W X 4' HT.		LANDSCAPE	BELLA VILLAGIO	EL
a construction of the cons	CONCRETE HEADER NOTE: ALL TREES BHALL COMP EDITION OF THE MADZIONA MIST TREE SPECIFICATIONS' SEE SE ANTING KEY NOC PROPERTY LINE / RIGHT OF WAY L DECOMPOSED GRANTE IN ALL PU SIGHT VISIBLITY TRIANSLE CASEN SIGHT VISIBLITY TRIANSLE CASEN SIGHT VISIBLITY TRIANSLE CASEN STORMWATER RETENTION. SEE CI FIRE HYDRAIT - NO PLANT MATER RIP RAP. SEE CIVIL ENG HANS. DIMINAGE STRUCTURE: SEE CIVIL SIDEWALK, SEE CIVIL ENG HANS. CONCRETE HEADER. SEE SHEET L- PUE SEE CIVIL ENG PLANS. CONCRETE HEADER. SEE SHEET L- PUE SEE CIVIL ENG. PLANS. CONCRETE HEADER. SEE SHEET L- BACK-RED OR COMP. SEE CIVIL ENG LANDSCAPE WATER METER. BACKCHEO WENEVER METER. SCREEN BENCH- & WABAREN VALLEY CONTE	PLAIN CONCRETE LY WITH THE LATEST ALEXORD SERV ASSOCIATION RECOMPOSED CITION 1903(9) (a) 20NING CODE: TES NE WITHOUS AREAS END FER COUNTY REQUIREMENTS VIL ENG, PLANS, LAL WITHIN 3' ENG, PLANS, P -11, DETAIL M.	6" W X 4' HT.		LANDSCAPE	BELLA VILLAGIO	0,
1/2/3/4/5/6/7/8/9/0/1/(2/3/2/5/6/1) (B)	CONCRETE HEADER NOTE: ALL TREES BHALL COME DETION OF THE MADZION NUME TREE SPECIFICATIONS' SEE SE ANTING KEY NO PROPERTY LINE / RIGHT OF WAYL DECOMPOSED GRAINTE IN ALL PL SIGNIT VISIBILITY TRANSLE EASEN STORWATER RETENTION. SEC O SIGNIT VISIBILITY TRANSLE EASEN STORWATER RETENTION. SEC O RIP RAP SEE OVIL ENG HANS DANINGE STRUCTURE: SEE OVIL SIGNIAUS ES RUCTURE: SEE SHEET L- DUE: SEE OVIL ENG PLANS. CURB SEE CIVIL ENG PLANS. CURB SEE CIVIL ENG PLANS. BOCK-RED OR SUCUL, OVY 10, SE SIGNIC HOMENTER: SCREENE BENCH, EV MORAGEN VALLEY CONT BENCH, EV DIE DECOMPOSED GRAVITE TI SE SHEET L-10 EDTIO.	PLAIN CONCRETE LY WITH THE LATEST ALENDED SERVY ASSOCIATION RECOMMENDED CITION 1903(6) (a) 20NING CODE. CITION 1903(6) (a) 20N	6" W X 4' HT.		Drawn By:	BELLA VILLAGIO	EL
	CONCRETE HEADER NOTE: ALL TREES BHALL COME DETION OF THE MADZION NUME TREE SPECIFICATIONS' SEE SE ANTING KEY NO PROPERTY LINE / RIGHT OF WAYL DECOMPOSED GRAINTE IN ALL PL SIGNIT VISIBILITY TRANSLE EASEN STORWATER RETENTION. SEC O SIGNIT VISIBILITY TRANSLE EASEN STORWATER RETENTION. SEC O RIP RAP SEE OVIL ENG HANS DANINGE STRUCTURE: SEE OVIL SIGNIAUS ES RUCTURE: SEE SHEET L- DUE: SEE OVIL ENG PLANS. CURB SEE CIVIL ENG PLANS. CURB SEE CIVIL ENG PLANS. BOCK-RED OR SUCUL, OVY 10, SE SIGNIC HOMENTER: SCREENE BENCH, EV MORAGEN VALLEY CONT BENCH, EV DIE DECOMPOSED GRAVITE TI SE SHEET L-10 EDTIO.	PLAIN CONCRETE LY WITH THE LATEST ALENDED SERVY ASSOCIATION RECOMMENDED CITION 1903(6) (a) 20NING CODE. CITION 1903(6) (a) 20N	6" W X 4' HT.		LANDSCAPE	BELLA VILLAGIO	EL 13003
12/3/4/5/6/7/8/9/11/12/13/4/5/6/11/18/19/19/19/19/19/19/19/19/19/19/19/19/19/	CONCRETE HEADER NOTE: ALL TREES BHALL COMP EDITION OF THE MADZION NUME TREE SPECIFICATIONS' SEE SE ANTING KEY NOS PROPERTY LINE / RIGHT OF WAY L DECOMPOSED GRANTE IN ALL PU SIGHT VISIBILITY TRIANSLE EASEN STORWATER RETENTION SEC FIRE HYDRANT - NO PLANT MATER RIP RAP SEE OVIL ENS FLANS DRAINAGE STRUCTURE. SEE OVIL SIGHT VISIBILITY TRIANSLE EASEN STORWATER RETENTION SEC ONCRETE HEADER. SEE SHEET L- SUCH LAYOUT. SEE SHEET L-3 CONCRETE HEADER. SEE SHEET L- JULE SEE OVIL ENS FLANS. ACCESSIBLE RAMP. SEE OVIL ENS ACCESSIBLE RAMP. SEE OVIL ENS BACKFLOW PREVENTER: SCREEN BACKFLOW PREVENTER: SCREEN BACKFLOW PREVENTER: SCREEN BACKFLOW PREVENTER: SCREEN SEE SHELL 11, DETAL Q SVIDE DECOMPOSED GRANTET SEE SHEET L-11, DETAL Q SVIDE DECOMPOSED GRANTER SEE SHELL 11, DETAL Q SVIDE DECOMPOSED GRANTER SVIDE DECOMPOS	PLAIN CONCRETE LY WITH THE LATEST ALENDED SERV ASSOCIATION RECOMMENDED CTION 1903(6) (a) 20NING CODE: DTES INE WITHOR AREAS HENT PER COLUTY REQUIREMENTS VILENS PLANS. AL WITHIN 3' ENG. PLANS. AL WITHIN SERVICES OF WITH SENSE SYMPLES OF WITH SENSE SYMPLES OF WITH SENSE SYMPLES OF WITH NE DESCRIPTION TO BE TAKEN WHEN S	-010-13/ S-04	DORING DAYS	Drawn By: Dob No: Dote:	BELLA VILLAGIO	EL 13003 9.30.13
	CONCRETE HEADER NOTE: ALL TREES BHALL COME EDITION OF THE MADZIONA INST TREE SPECIFICATIONS' SEE SE ANTING KEYNOS PROPERTY LINE / RIGHT OF WAYL DECOMPOSED GRANTE IN ALL PL SIGHT VISIBLITY TRANSLE EASEN SIGHT VISIBLITY TRANSLE CASEN SIGHT VISIBLITY TRANSLE CASEN SIGNAMACE RETENTION SEE CI PILE SEE CIVIL ENG PLANS CURRE TE HEADER. SEE SHEET L- PILE SEE CIVIL ENG PLANS CURRE TE HEADER. SEE SHEET L- BENCH- 6Y WABASH VALLEY CONFE BENCH- 10FALL 20 WIDE DECOMPOSED GRANTE TI SE SHEET LITI DETAL 0. 20 WIDE DECOMPOSED GRANTE TI SE SHEET LITI DETAL 0. 20 WIDE DECOMPOSED GRANTE TI SENTING LANGSCAFE IRRIGATION ENTITY DRIVE, SEG WARDE AND THE SE SHEET L- DILARCE SHERE SHE FLANS 20 WIDE DECOMPOSED GRANTE TI SENTING LANGSCAFE IRRIGATION ENTITY DRIVE, SEG WARDE AND THE SE SHE	PLAIN CONCRETE LY WITH THE LATEST ALEXORD SERVY ASSOCIATION RECOMENCED CITION 1903(9) (a) 20NING CODE CITION 1903(9) (a) 20N	-010-13/ S-04	HOUDIG B-1100	Drawn By: Dob No: Dote:	BELLA VILLAGIO	EL 13003 9.30.13
	CONCRETE HEADER NOTE: ALL TREES BHALL COMP EDITION OF THE MADZION NUT TREE SPECIFICATIONS' SEE SE ANTING KEY NOS PROPERTY LINE / RIGHT OF WAY L DECOMPOSED GRANTE IN ALL PU SIGHT VISIBILITY TRIANSLE EASEN STORWATER RETENTION SEC O FIRE HYDRANT - NO PLANT MATER RIP RAP SEE OVIL ENS FLANS DRAINAGE SER VILL PLANS ENTRY MONUMENT. SEE SHEET L- WALL LAVOUT. SEE SHEET L- WALL LAVOUT. SEE SHEET L- UL SEE OVIL ENS PLANS. ACCESSIBLE FRAMP. SEE OVIL ENS CONCRETE HEADER. SEE SHEET L- UL SEE OVIL ENS PLANS. ACCESSIBLE FRAMP. SEE OVIL ENS CAURS SEE OVIL ENS PLANS. ACCESSIBLE FRAMP. SEE OVIL ENS CONCRETE HEADER. SEE SHEET L- BUCH. SEE OVIL ENS PLANS. ACCESSIBLE FRAMP. SEE OVIL ENS CAURS SEE OVIL ENS PLANS. ACCESSIBLE FRAMP. SEE OVIL ENS CAURS SEE OVIL ENS PLANS. BENCH- & WABASH VALLEY CONT SHE DECOMPOSED GRANTET SEE SHEET SEE OVIE DE OVIL SEE SHEET OF SEE SHEET RETER BENCH- & WABASH VALLEY CONT SHE SHEET SHE SHEET RETER BENCH- & WABASH VALLEY CONT SHE SHEET SHE SHE SHEET RETER BENCH- & WABASH VALLEY CONT SHE SHEET SHE SHEET RETER BENCH- & WABASH VALLEY CONT SHE SHEET SHE SHEET RETER SHE SHEET SHE SHEET SHEET RETER SHE SHEET SHE SHEET RETER SHE SHE SHE SHE SHEET RETER SHE SHEET SHE SHEET RETER SHE SHE SHE SHE SHE SHE SHEET RETER SHE SHE SHE SHE SHE SHE SHEET RETER SHE SHE SHE SHE SHE SHE SHE SHE SHE SHE	PLAIN CONCRETE LY WITH THE LATEST AMENOED ENTY ASSOCIATION RECOMMENDED CTION 1903(6) (a) 20NING CODE. TES TES INE WITING AREAS IENT PER COUNTY REQUIREMENTS VILENS, PLANS, IAL WITHIN 3' ENG, PLANS, P -11, DETAIL M. INE INE PLANS, WITHINGHRUBS, DEGRAPY SERIES & WITH S MEET LTI, DETAIL I. WITHINGHRUBS, DEGRAPY SERIES & WITH IS MEASURED INE EASSMENT, INE EASSMENT, INTER EASSMENT, INE EASSMENT, INTER EASSMENT, INE EASS	-010-13/ 5-04	DORING DAYS	Drawn By: Dob No: Dote:	bella VILLAGIO	EL 13003 9.30.13